

Pou Herenga Tai Twin Coast Cycle Trail

Pou Herenga Tai Twin Coast Cycle Trail

Public Road



(C) Crown Copyright Reserved.

Data sourced from Land Information New Zealand Data Service.

Licensed for re-use under the Creative Commons Attribution 4.0 International Licence.

The information in this map was derived from digital databases. Care was taken in the creation of this map, however, Far North District Council and its contactors cannot accept any responsibility for errors, omissions or positional accuracy. Not to be used for navigation.

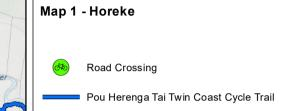
10 Km

Far North District Council Te Kaunihera o Tai Tokerau ki te Raki

A4 Scale: 1:300,000







Public Road

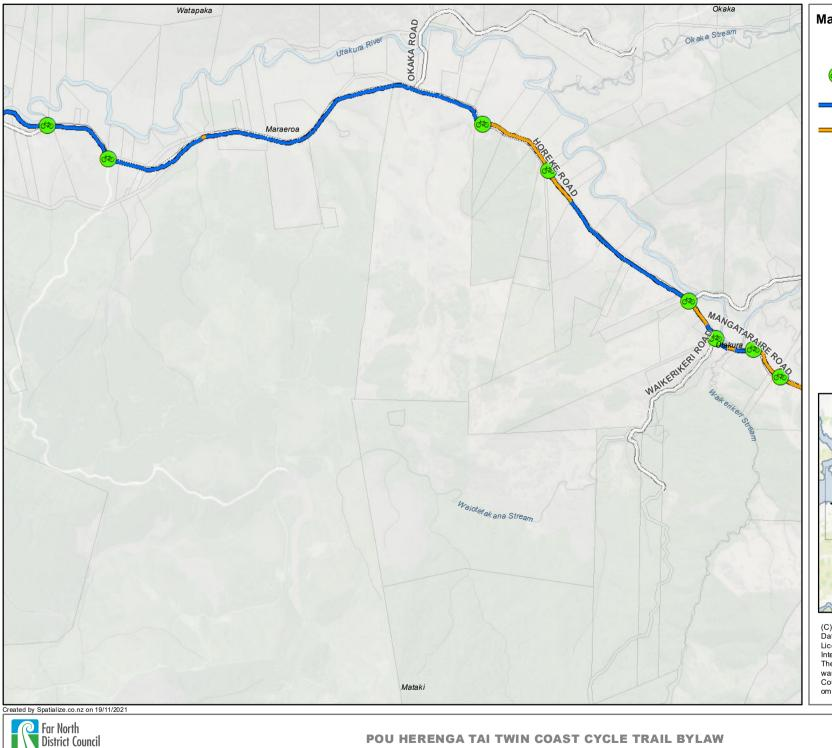


(C) Crown Copyright Reserved.

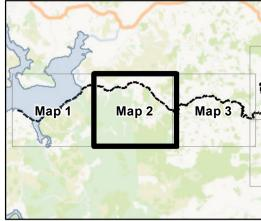
Data sourced from Land Information New Zealand Data Service. Licensed for re-use under the Creative Commons Attribution 4.0 International Licence.

The information in this map was derived from digital databases. Care was taken in the creation of this map, however, Far North District Council and its contactors cannot accept any responsibility for errors, omissions or positional accuracy. Not to be used for navigation.

A4 Scale: 1:25,000



Map 2 - Maraeroa Road Crossing Pou Herenga Tai Twin Coast Cycle Trail Public Road

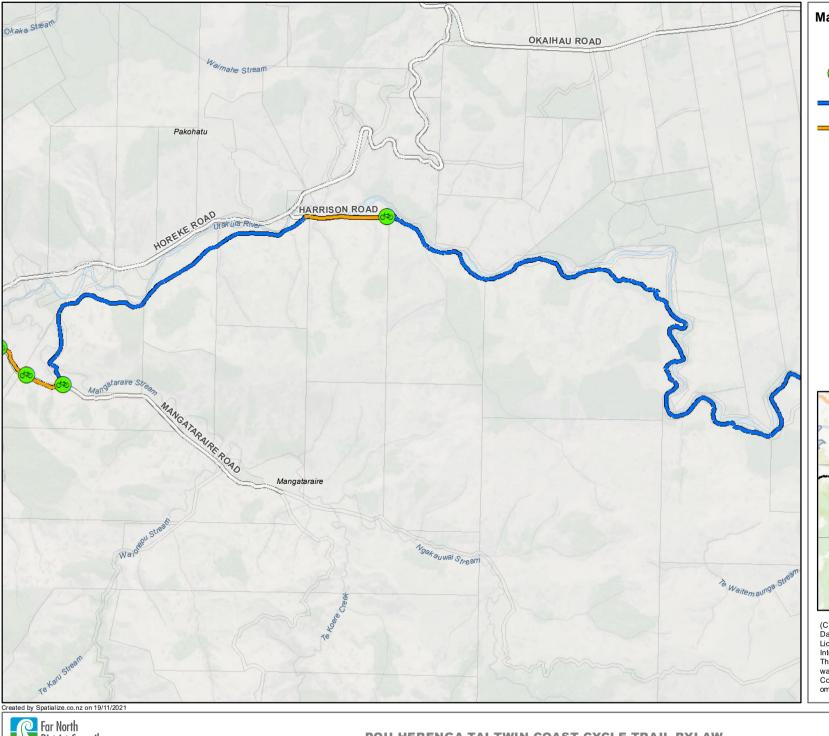


(C) Crown Copyright Reserved.

Data sourced from Land Information New Zealand Data Service. Licensed for re-use under the Creative Commons Attribution 4.0 International Licence.

The information in this map was derived from digital databases. Care was taken in the creation of this map, however, Far North District Council and its contactors cannot accept any responsibility for errors, omissions or positional accuracy. Not to be used for navigation.

Te Kaunihera o Tai Tokerau ki te Raki



Map 3 - Utakura River Road Crossing Pou Herenga Tai Twin Coast Cycle Trail Public Road



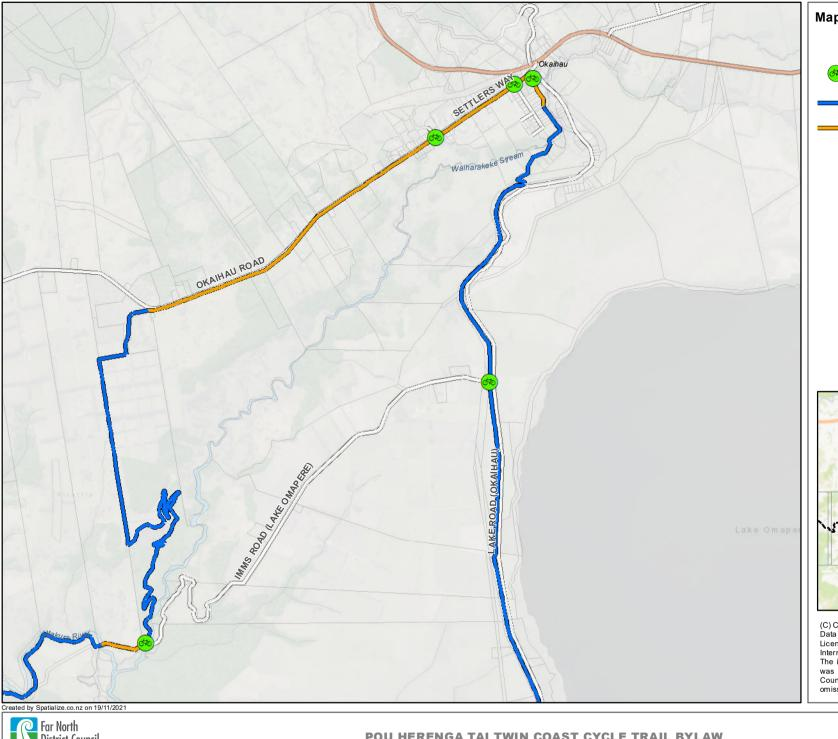
(C) Crown Copyright Reserved.

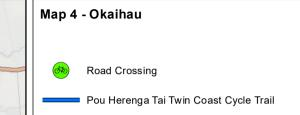
Data sourced from Land Information New Zealand Data Service. Licensed for re-use under the Creative Commons Attribution 4.0 International Licence.

The information in this map was derived from digital databases. Care was taken in the creation of this map, however, Far North District Council and its contactors cannot accept any responsibility for errors, omissions or positional accuracy. Not to be used for navigation.

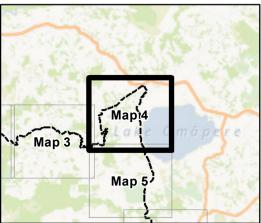
District Council Te Kaunihera o Tai Tokerau ki te Raki

A4 Scale: 1:25,000





Public Road



(C) Crown Copyright Reserved.

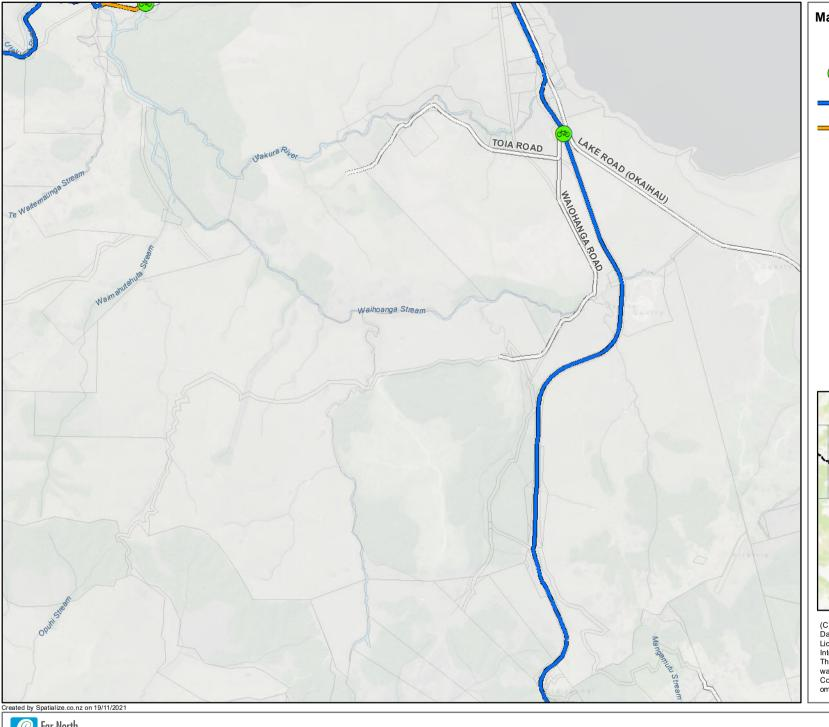
Data sourced from Land Information New Zealand Data Service.

Licensed for re-use under the Creative Commons Attribution 4.0 International Licence.

The information in this map was derived from digital databases. Care was taken in the creation of this map, however, Far North District Council and its contactors cannot accept any responsibility for errors, omissions or positional accuracy. Not to be used for navigation.

Far North District Council Te Kaunihera o Tai Tokerau ki te Raki

A4 Scale: 1:25,000



Map 5 - Toia Road Road Crossing Pou Herenga Tai Twin Coast Cycle Trail Public Road

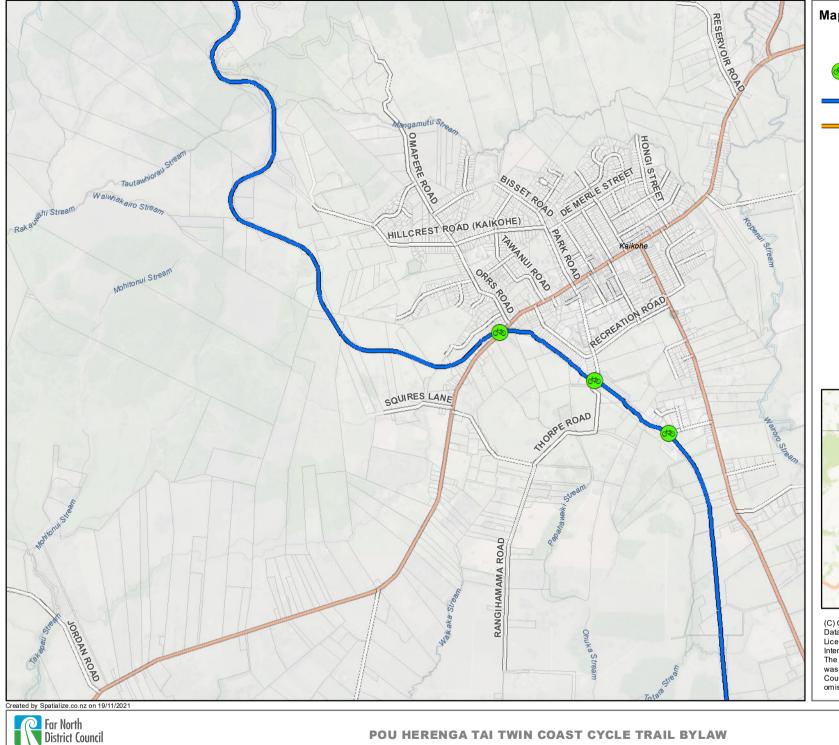


(C) Crown Copyright Reserved.

Data sourced from Land Information New Zealand Data Service.

Licensed for re-use under the Creative Commons Attribution 4.0 International Licence.

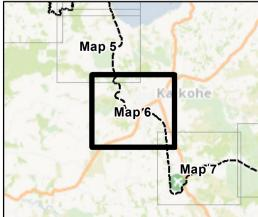
The information in this map was derived from digital databases. Care was taken in the creation of this map, however, Far North District Council and its contactors cannot accept any responsibility for errors, omissions or positional accuracy. Not to be used for navigation.



Map 6 - Kaikohe Road Crossing

Pou Herenga Tai Twin Coast Cycle Trail

Public Road



(C) Crown Copyright Reserved.

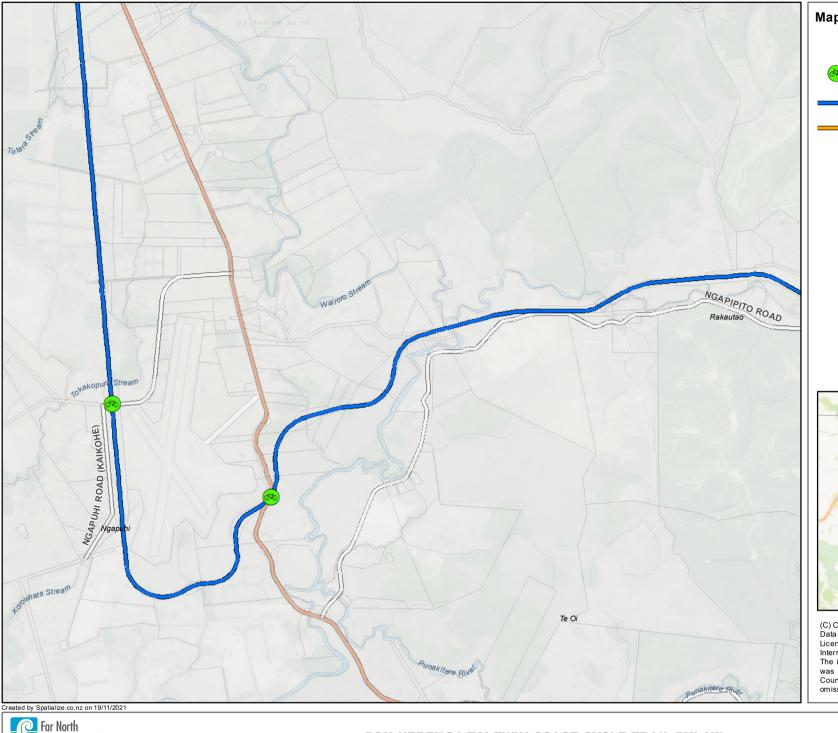
Data sourced from Land Information New Zealand Data Service. Licensed for re-use under the Creative Commons Attribution 4.0 International Licence.

The information in this map was derived from digital databases. Care was taken in the creation of this map, however, Far North District Council and its contactors cannot accept any responsibility for errors, omissions or positional accuracy. Not to be used for navigation.

**POU HERENGA TAI TWIN COAST CYCLE TRAIL BYLAW** 

A4 Scale: 1:25,000









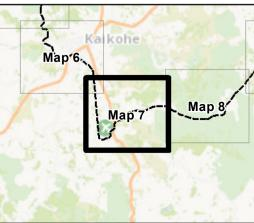
Road Crossing



Pou Herenga Tai Twin Coast Cycle Trail



Public Road

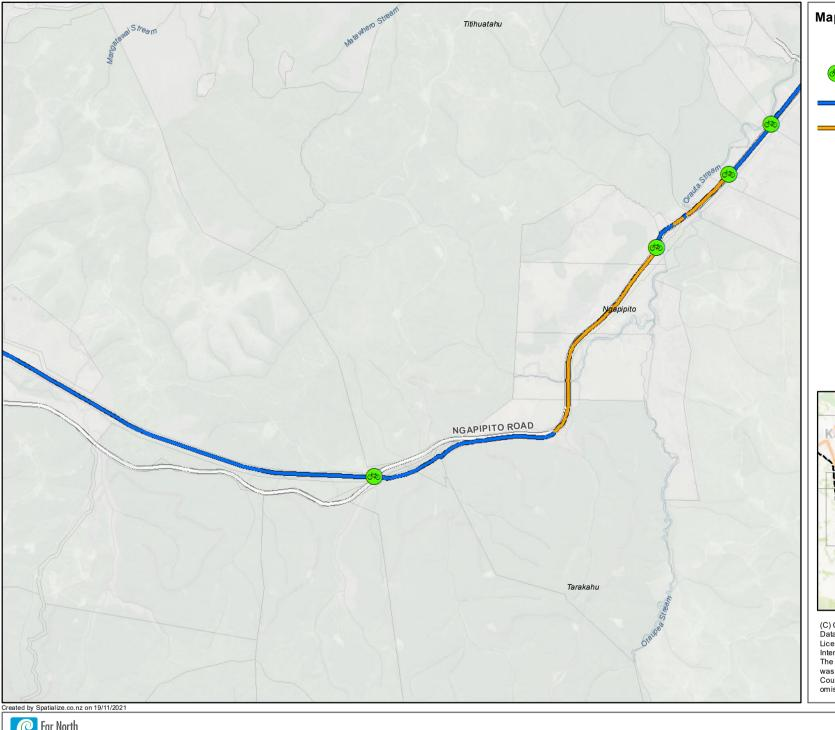


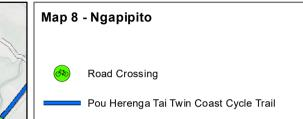
(C) Crown Copyright Reserved.

Data sourced from Land Information New Zealand Data Service. Licensed for re-use under the Creative Commons Attribution 4.0 International Licence.

The information in this map was derived from digital databases. Care was taken in the creation of this map, however, Far North District Council and its contactors cannot accept any responsibility for errors, omissions or positional accuracy. Not to be used for navigation.

Far North District Council Te Kaunihera o Tai Tokerau ki te Raki





Public Road

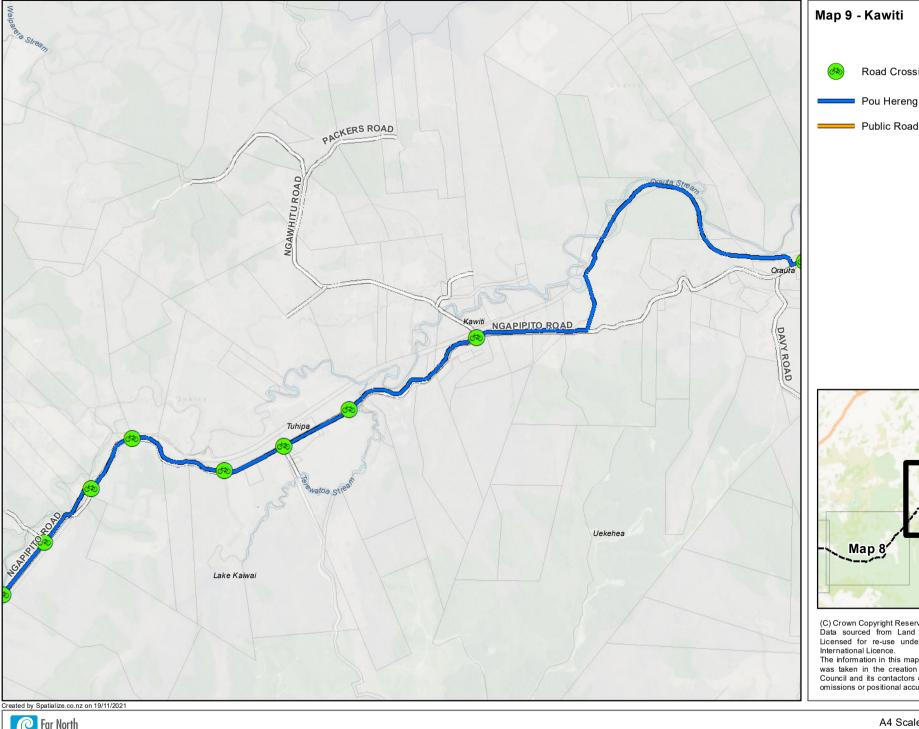


(C) Crown Copyright Reserved.

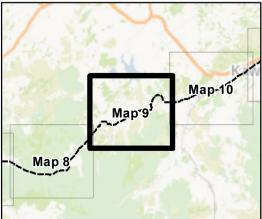
Data sourced from Land Information New Zealand Data Service. Licensed for re-use under the Creative Commons Attribution 4.0 International Licence.

The information in this map was derived from digital databases. Care was taken in the creation of this map, however, Far North District Council and its contactors cannot accept any responsibility for errors, omissions or positional accuracy. Not to be used for navigation.

Far North District Council Te Kaunihera o Tai Tokerau ki te Raki



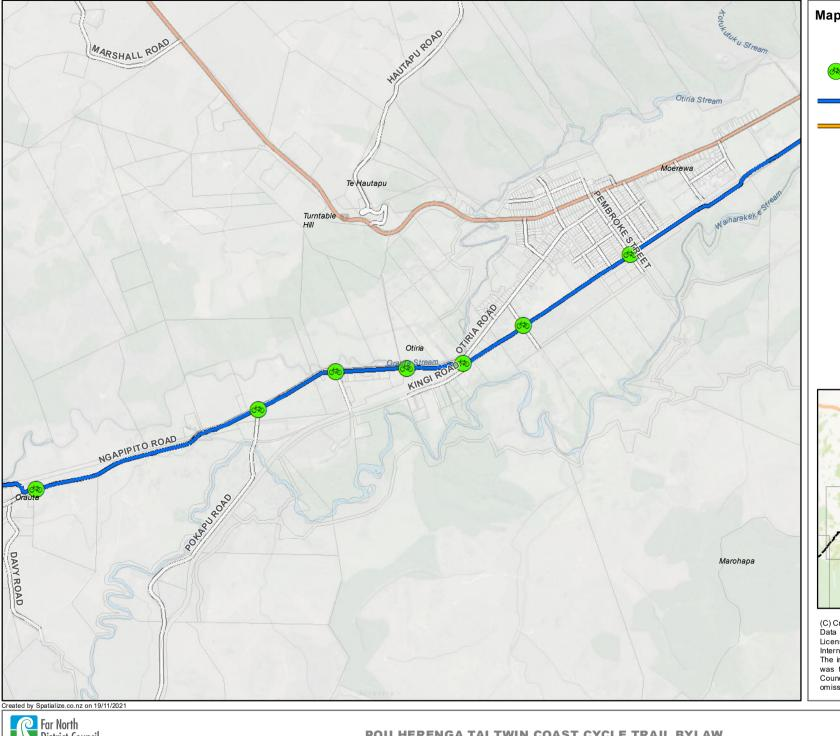
Map 9 - Kawiti Road Crossing Pou Herenga Tai Twin Coast Cycle Trail



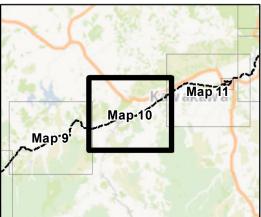
(C) Crown Copyright Reserved.

Data sourced from Land Information New Zealand Data Service. Licensed for re-use under the Creative Commons Attribution 4.0 International Licence.

The information in this map was derived from digital databases. Care was taken in the creation of this map, however, Far North District Council and its contactors cannot accept any responsibility for errors, omissions or positional accuracy. Not to be used for navigation.



Map 10 - Moerewa Road Crossing Pou Herenga Tai Twin Coast Cycle Trail Public Road



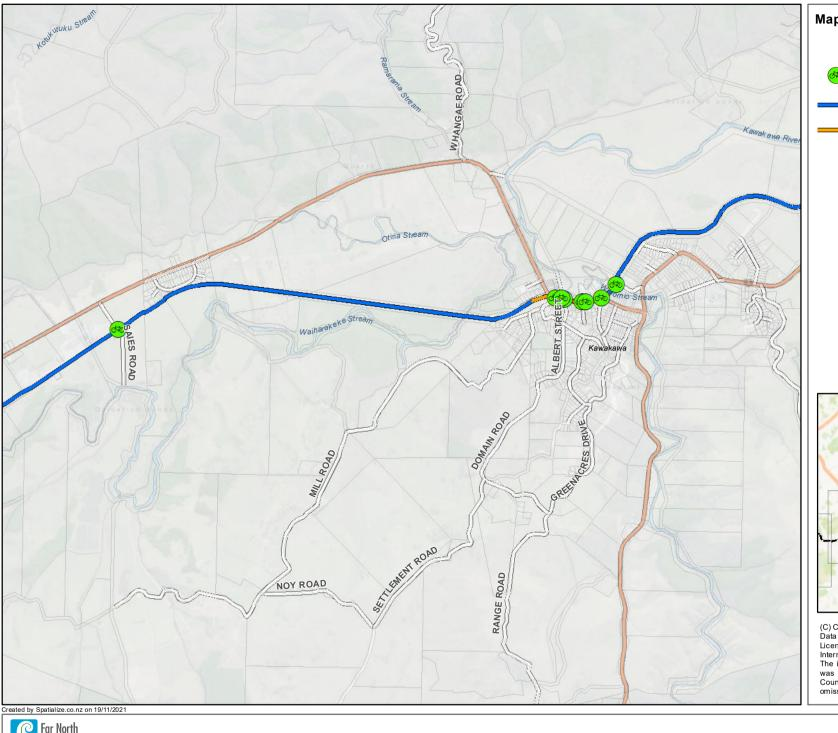
(C) Crown Copyright Reserved.

Data sourced from Land Information New Zealand Data Service. Licensed for re-use under the Creative Commons Attribution 4.0 International Licence.

The information in this map was derived from digital databases. Care was taken in the creation of this map, however, Far North District Council and its contactors cannot accept any responsibility for errors, omissions or positional accuracy. Not to be used for navigation.

District Council Te Kaunihera o Tai Tokerau ki te Raki

A4 Scale: 1:25,000



Map 11 - Kawakawa Road Crossing Pou Herenga Tai Twin Coast Cycle Trail

Public Road



(C) Crown Copyright Reserved.

Data sourced from Land Information New Zealand Data Service. Licensed for re-use under the Creative Commons Attribution 4.0 International Licence.

The information in this map was derived from digital databases. Care was taken in the creation of this map, however, Far North District Council and its contactors cannot accept any responsibility for errors, omissions or positional accuracy. Not to be used for navigation.

Far North District Council

Te Kaunihera o Tai Tokerau ki te Raki



Map 12 - Central Kawakawa

Road Crossing

Public Road

Pou Herenga Tai Twin Coast Cycle Trail

(C) Crown Copyright Reserved.

Data sourced from Land Information New Zealand Data Service.

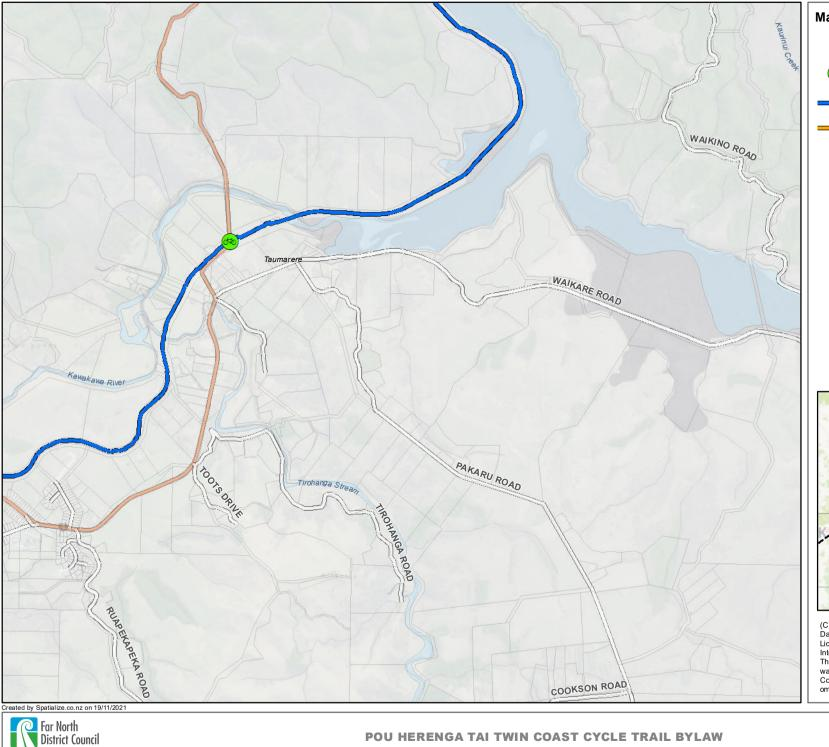
Licensed for re-use under the Creative Commons Attribution 4.0 International Licence.

Map 12

The information in this map was derived from digital databases. Care was taken in the creation of this map, however, Far North District Council and its contactors cannot accept any responsibility for errors, omissions or positional accuracy. Not to be used for navigation.

A4 Scale: 1:3,500

0.15 Km



Map 13 - Taumarere Road Crossing Pou Herenga Tai Twin Coast Cycle Trail

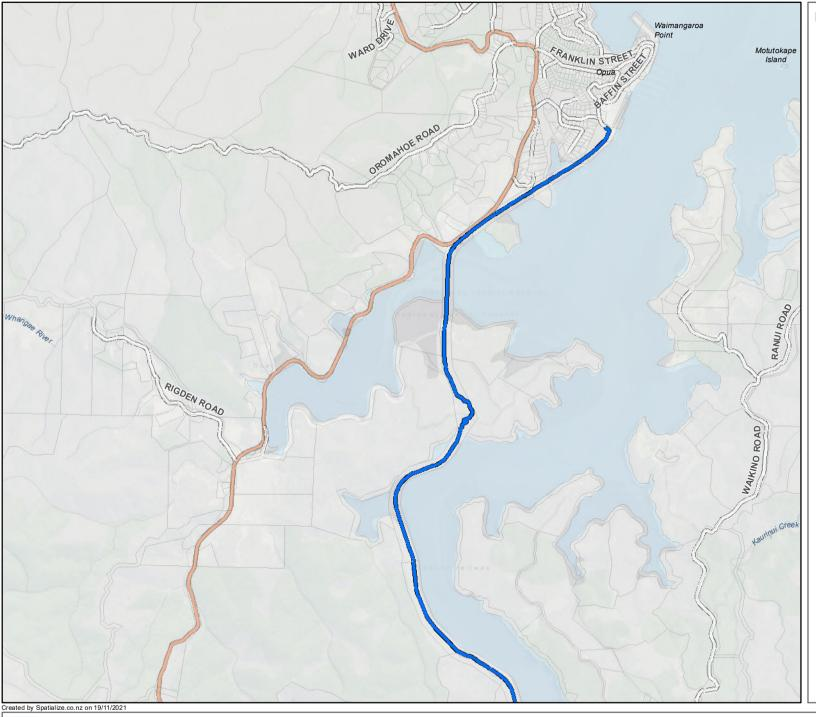
Public Road



(C) Crown Copyright Reserved.

Data sourced from Land Information New Zealand Data Service. Licensed for re-use under the Creative Commons Attribution 4.0 International Licence.

The information in this map was derived from digital databases. Care was taken in the creation of this map, however, Far North District Council and its contactors cannot accept any responsibility for errors, omissions or positional accuracy. Not to be used for navigation.



Map 14 - Opua

Pou Herenga Tai Twin Coast Cycle Trail



(C) Crown Copyright Reserved.

Data sourced from Land Information New Zealand Data Service. Licensed for re-use under the Creative Commons Attribution 4.0 International Licence.

The information in this map was derived from digital databases. Care was taken in the creation of this map, however, Far North District Council and its contactors cannot accept any responsibility for errors, omissions or positional accuracy. Not to be used for navigation.

Far North District Council